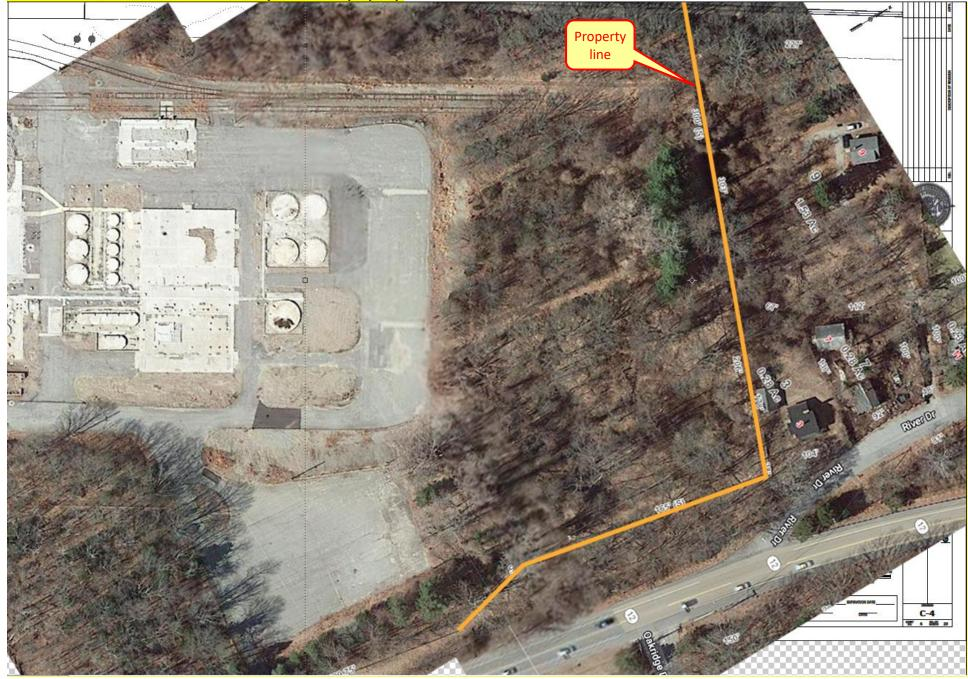
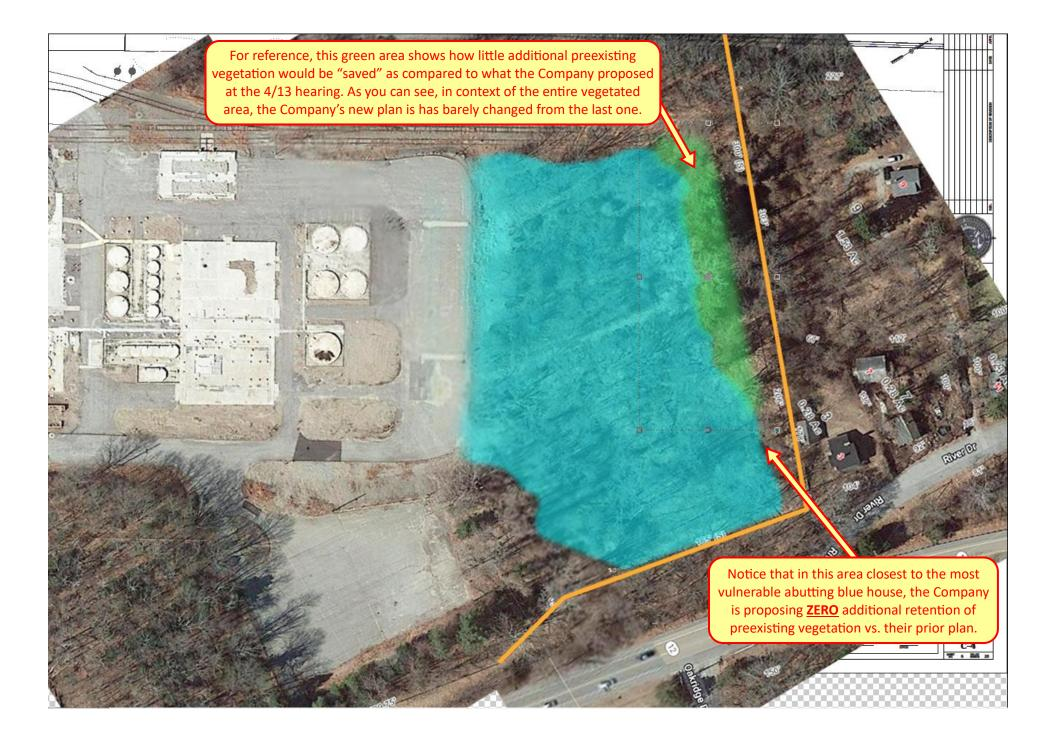
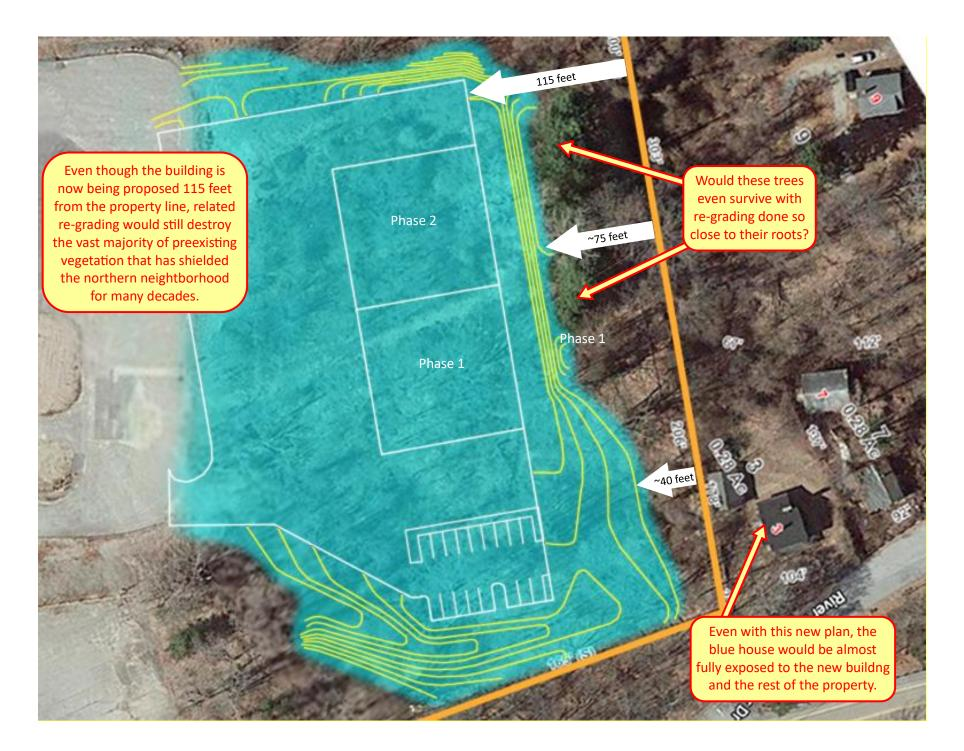
## Overhead view, north section of Gales Ferry Intermodal property.











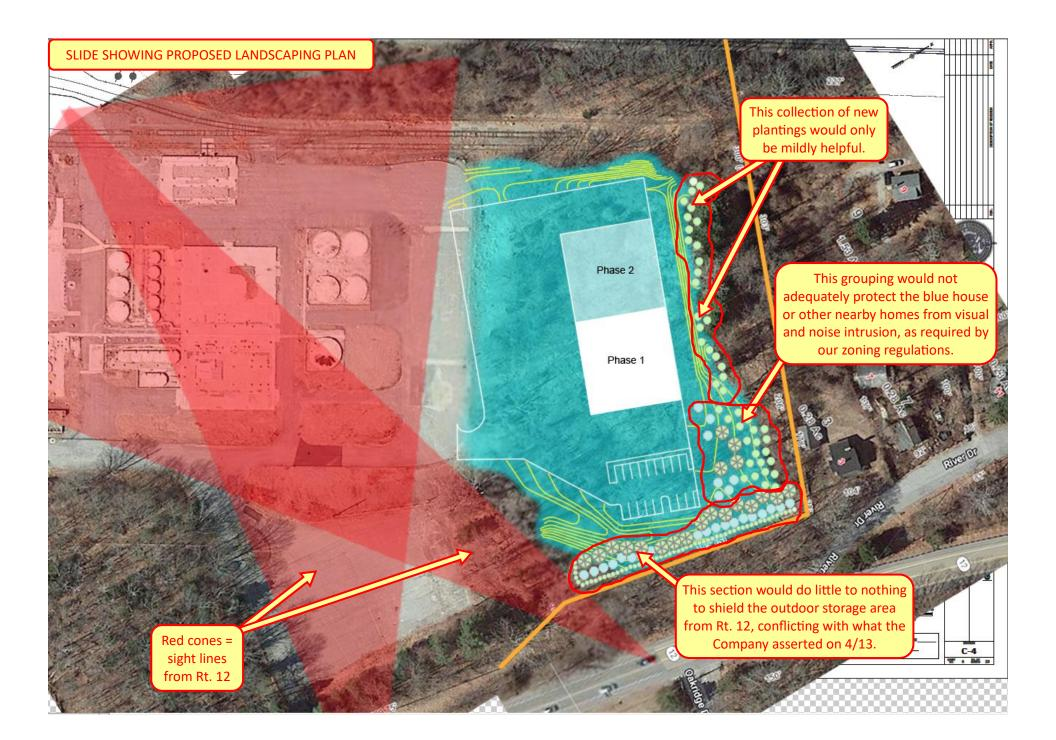
The red cones represent sight lines from the blue (#3) and red (#9) abutting houses. Even at the building's revised location, this conflicts with the Company's assertion that the building itself would adequately buffer the laydown area from the northern neighborhood. And of course, the building itself would be mostly visible at this proposed location.

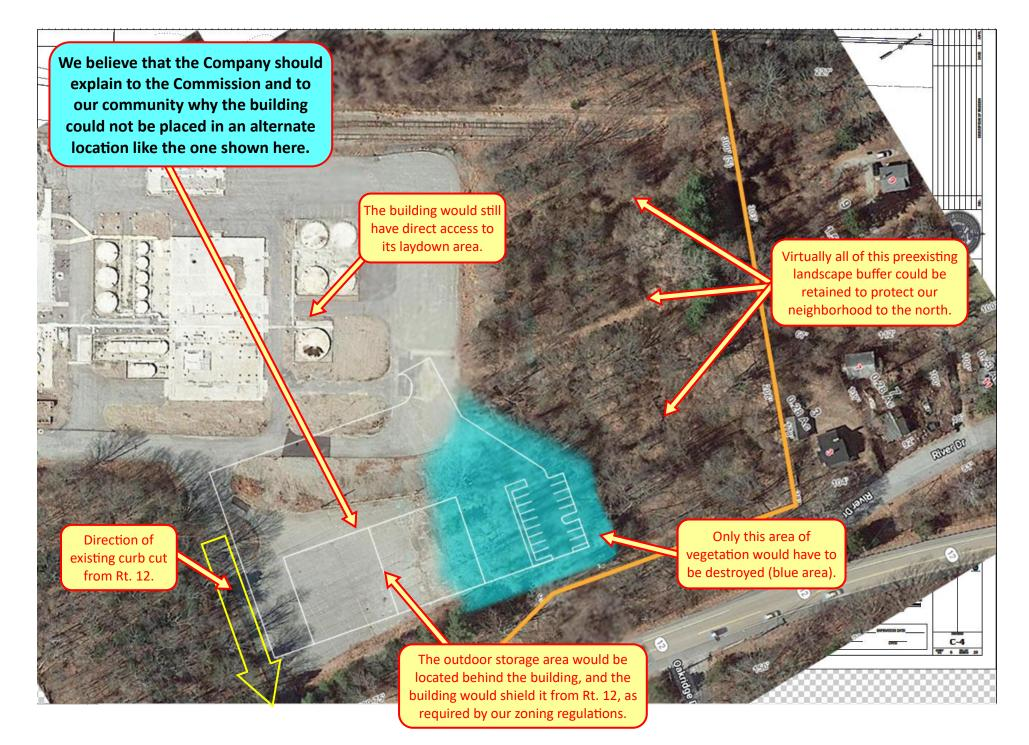
Phase 2

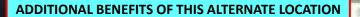
Phase 1

HILL

C-4







3

This alternate building location would not conflict with these two buildings which were included in the Company's master plan presented to our Commission on 2/9/23. Plenty of buffer for homes on River Drive ...

... <u>and</u> for those on Oakridge Drive.

The other nearest parcels to this alternate building location are Industrial, not Residential. **O'BURNEY**